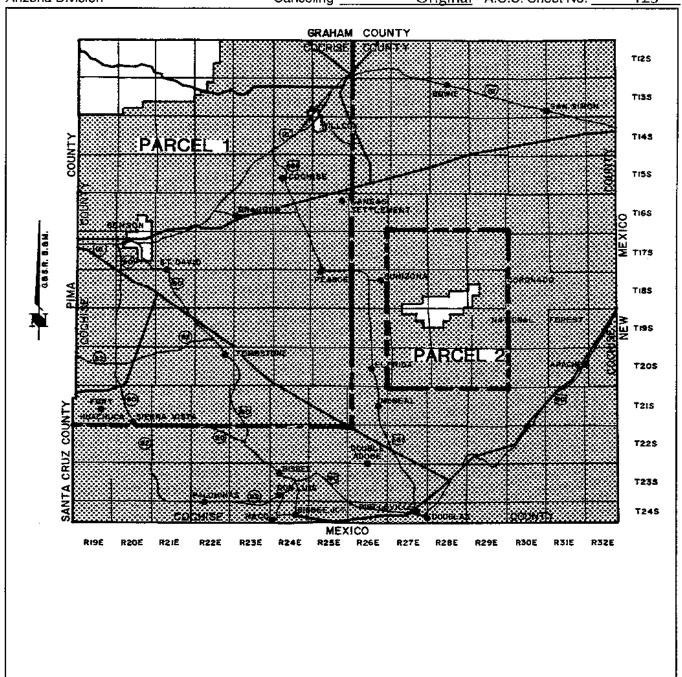
P.O. Box 98510 Las Vegas, Nevada 89193-8510 Arizona Gas Tariff No. 7 Arizona Division

Canceling First Revised A.C.C. Sheet No. 123

A.C.C. Sheet No. 123



COCHIS	E COUNTY	
DISTRIBUTION	SERVICE AREA	•
SCALE: N.T.S.	DRAWN)	C.W.C.
DATE:2-23-98	CK BY:	A.T.

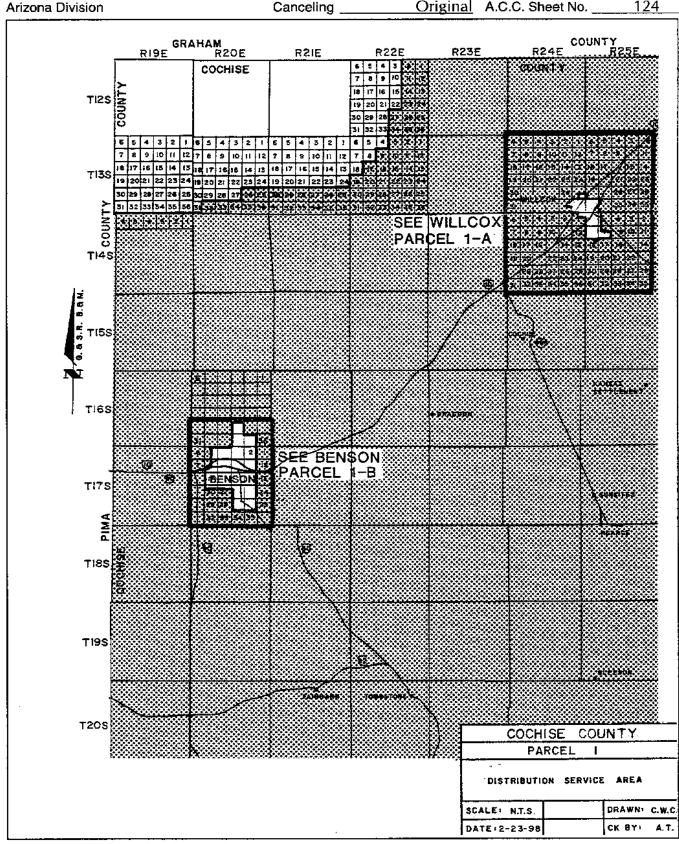
Issued On March 2, 1998

Docket No. G-01551A-97-0226

Issued by Edward S. Zub Senior Vice President

Effective March 4, 1998
Decision No. 60591

First Revised A.C.C. Sheet No. 1 Original A.C.C. Sheet No. Canceling

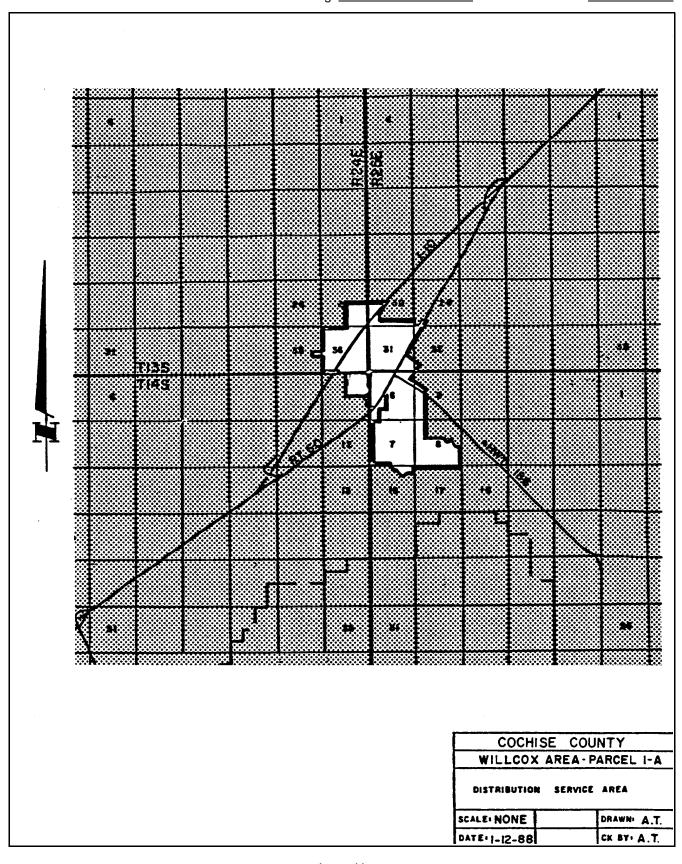


March 2, 1998 Issued On G-01551A-97-0226 Docket No.

Issued by Edward S. Zub Senior Vice President

March 4, 1998 Effective 60591 Decision No.

\_\_\_\_\_Original A.C.C. Sheet No. \_\_\_\_\_125
Canceling \_\_\_\_\_ A.C.C. Sheet No. \_\_\_\_\_



Issued On August 29, 1997

Docket No. U-1551-96-596

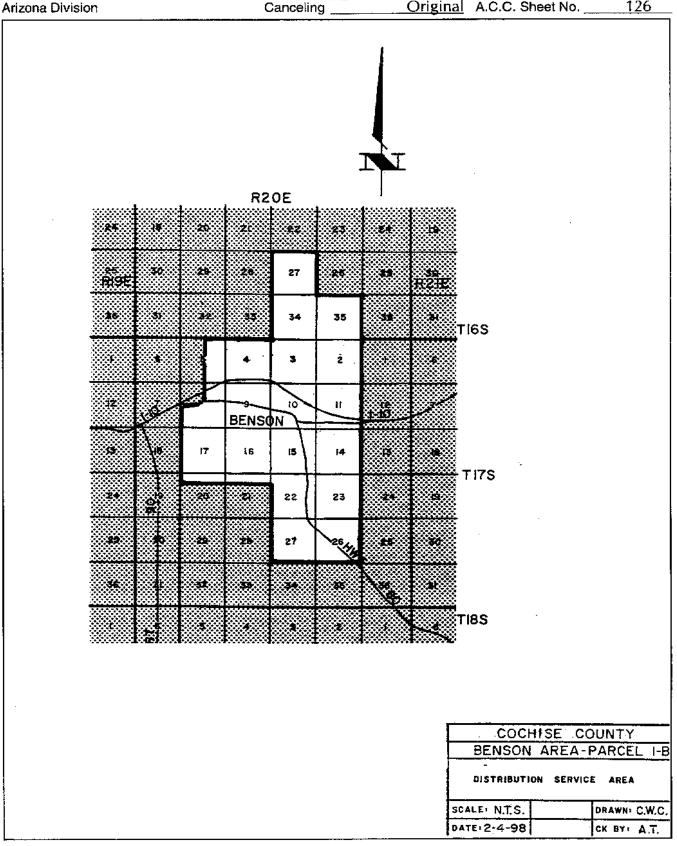
Issued by Edward S. Zub Senior Vice President

Effective September 1, 1997

Decision No. 60352

Las Vegas, Nevada 89193-8510 Arizona Gas Tariff No. 7

First Revised A.C.C. Sheet No. 126
Canceling Original A.C.C. Sheet No. 126

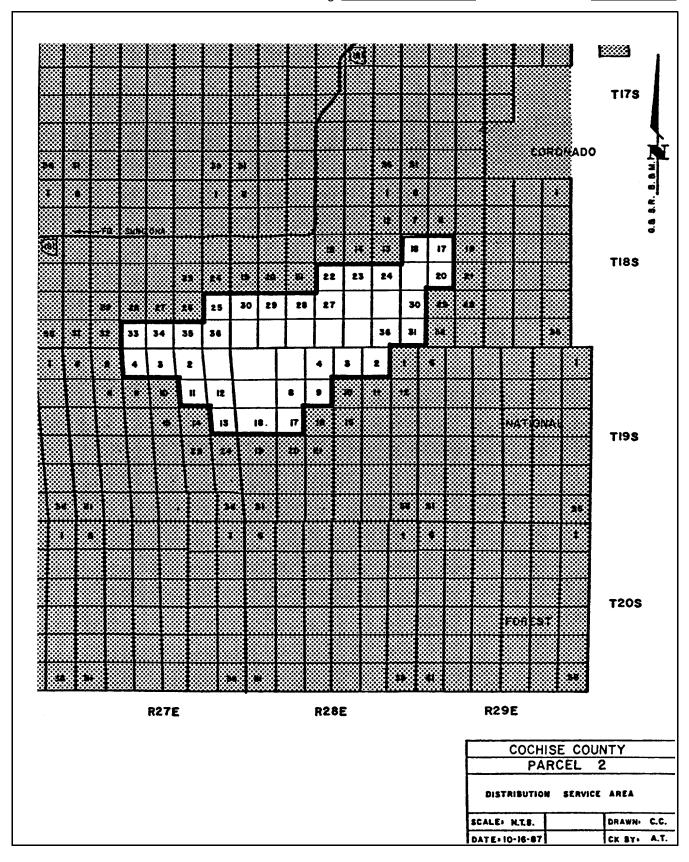


Issued On	March 2, 1998
Docket No.	G-01551A-97-0226

Issued by Edward S. Zub Senior Vice President

Effective March 4, 1998
Decision No. 60591

Arizona Gas Tariff No. 7



Issued On August 29, 1997

Docket No. U-1551-96-596

Issued by Edward S. Zub Senior Vice President

Effective September 1, 1997

Decision No. 60352

	Original	A.C.C. Sheet No	128
Canceling		A.C.C. Sheet No.	

# **CERTIFICATED GAS SERVICE AREA**

The service area of Southwest Gas Corporation within the County of Cochise, State of Arizona, Gila and Salt River Baseline and Meridian, includes the following described area:

- 1. Township 12 South, Range 22 East, All of Sections 1, 2, 11, 12, 13, 14, 23, 24, 25, 26, 27, 34, 35 and 36.
- 2. Township 12 South, Ranges 23, 24, 25, 26, 27, 28, 29, 30, 31 and 32 East.
- 3. Township 13 South, Range 20 East, All of Sections 25, 26, 32, 33, 34, 35 and 36.
- 4. Township 13 South, Range 21 East, All of Sections 25, 26, 27, 28, 29, 30, 31, 32, 33, 34, 35 and 36.
- 5. Township 13 South, Range 22 East, All of Sections 1, 2, 3, 9, 10, 11, 12, 13, 14, 15, 16, 17, 19, 20, 21, 22, 23, 24, 25, 26, 27, 28, 29, 30, 31, 32, 33, 34, 35 and 36.
- 6. Township 13 South, Ranges 23, 24, 25, 26, 27, 28, 29, 30, 31 and 32 East.
- 7. Township 14 South, Ranges 19, 20, 21, 22, 23, 24, 25, 26, 27, 28, 29, 30, 31 and 32 East.
- 8. Township 15 South, Ranges 19, 20, 21, 22, 23, 24, 25, 26, 27, 28, 29, 30, 31 and 32 East.
- 9. Township 16 South, Ranges 19, 20, 21, 22, 23, 24, 25, 26, 27, 28, 29, 30, 31 and 32 Fast.
- 10. Township 17 South, Ranges 19, 20, 21, 22, 23, 24, 25, 26, 27, 28, 29, 30, 31 and 32 East.
- 11. Township 18 South, Ranges 19, 20, 21, 22, 23, 24, 25, 26, 30, 31 and 32 East.
- 12. Township 18 South, Range 27 East, All of Sections 1, 2, 3, 4, 5, 6, 7, 8, 9, 10, 11, 12, 13, 14, 15, 16, 17, 18, 19, 20, 21, 22, 23, 24, 26, 27, 28, 29, 30, 31 and 32.

	4	Issued by		0   1 1007	
Issued On _	August 29, 1997	Edward S. Zub	Effective	September 1, 1997	
Docket No	U-1551-96-596	Senior Vice President	Decision No.	60352	

	Original	A.C.C. Sheet No	129
Canceling		A.C.C. Sheet No.	

# CERTIFICATED GAS SERVICE AREA

(Continued)

- 13. Township 18 South, Range 28 East, All of Sections 1, 2, 3, 4, 5, 6, 7, 8, 9, 10, 11, 12, 13, 14, 15, 16, 17, 18, 19, 20 and 21.
- 14. Township 18 South, Range 29 East, All of Sections 1, 2, 3, 4, 5, 6, 7, 8, 9, 10, 11, 12, 13, 14, 15, 16, 21, 22, 23, 24, 25, 26, 27, 28, 29, 32, 33, 34, 35 and 36.
- 15. Township 19 South, Ranges 19, 20, 21, 22, 23, 24, 25, 26, 29, 30, 31 and 32 East.
- 16. Township 19 South, Range 27 East, All of Sections 5, 6, 7, 8, 9, 10, 14, 15, 16, 17, 18, 19, 20, 21, 22, 23, 24, 25, 26, 27, 28, 29, 30, 31, 32, 33, 34, 35 and 36.
- 17. Township 19 South, Range 28 East, All of Sections 1, 10, 11, 12, 13, 14, 15, 16, 19, 20, 21, 22, 23, 24, 25, 26, 27, 28, 29, 30, 31, 32, 33, 34, 35 and 36.
- 18. Township 20 South, Ranges 19, 20, 21, 22, 23, 24, 25, 26, 27, 28, 29, 30, 31 and 32 East.
- 19. Township 21 South, Ranges 19, 20, 21, 22, 23, 24, 25, 26, 27, 28, 29, 30, 31 and 32 East.
- 20. Township 22 South, Ranges 19, 20, 21, 22, 23, 24, 25, 26, 27, 28, 29, 30, 31 and 32 East.
- 21. Township 23 South, Ranges 19, 20, 21, 22, 23, 24, 25, 26, 27, 28, 29, 30, 31 and 32 Fast.
- 22. Township 24 South, Ranges 19, 20, 21, 22, 23, 24, 25, 26, 27, 28, 29, 30, 31 and 32 East.
- 23. Areas adjacent to the EL Paso Natural Gas Company gas transmission main in Township 12 South, Range 19 East; Township 12 South, Range 20 East; Township 12 South, Range 21 East; Township 13 South, Range 21 East; and Township 13 South, Range 22 East.

		Issued by		0   1 1007
Issued On	August 29, 1997	Edward S. Zub	Effective	September 1, 1997
Docket No.	U-1551-96-596	Senior Vice President	Decision No.	60352

	Original	A.C.C. Sheet No	130
Canceling		A.C.C. Sheet No.	

# <u>CERTIFICATED GAS SERVICE AREA</u> (Continued)

# **EXCEPTING**

The city limits of Willcox, Arizona, more particularly described as follows:

1. Township 13 South, Range 24 East.

Section 25, SE 1/4

Section 35, N 1/2 NE 1/4 SE 1/4

Section 36, All

2. Township 13 South, Range 25 East.

Section 29, S 1/2 SW 1/4 SW 1/4

Section 30, W 1/2 SW 1/4, W 1/2 NE 1/4 SW 1/4, S 1/2 SE 1/4, SW 1/4, S 1/2 S 1/2 SE 1/4

Section 31, W 1/2, NE 1/4, W 1/2 SE 1/4, W 1/2 NE 1/4 SE 1/4, SE 1/4, SE 1/4

Section 32, NW 1/4 NW 1/4, W 1/2 SW 1/4 NW 1/4, W 1/2 SW 1/4 SW 1/4

3. Township 14 South, Range 24 East.

Section 1, NE 1/4.

4. Township 14 South, Range 25 East.

Section 5, SW 1/4 NW 1/4, W 1/2 SW 1/4

Section 6, E 1/2, NW 1/4, NW 1/4 SW 1/4, E 1/2 NE 1/4 SW 1/4, SE 1/4 SW 1/4

Section 7, All

Section 8, W 1/2 NW 1/4, S 1/2 SE 1/4 NW 1/2, S 1/2 SW 1/4 NE 1/4, SW 1/4, W 1/2 SE 1/4, W 1/2 E 1/2 SE 1/4

Section 18, N 1/2 NE 1/4

	A	Issued by		C I I 1 1007
Issued On	August 29, 1997	Edward S. Zub	Effective	September 1, 1997
Docket No.	U-1551-96-596	Senior Vice President	Decision No.	60352

	First Revised	A.C.C. Sheet No.	131
Canceling	Original	A.C.C. Sheet No.	131

# <u>CERTIFICATED GAS SERVICE AREA</u> (Continued)

# ALSO EXCEPTING

The city limits of Benson, Arizona, more particularly described as follows:

1. Township 16 South, Range 20 East.

Sections 27, 34 and 35, All

2. Township 17 South, Range 20 East.

Sections 2, 3 and 4, All

Section 5, E 1/2

Section 8, E 1/2 and all that portion south of the south right-of-way of Highway 80 in the NW 1/4 and SW 1/4

Sections 9, 10, 11, 14, 15, 16 and 17, All

Section 20, N 1/2 N 1/2

Section 21, N 1/2 N 1/2

Sections 22, 23, 26 and 27, All

Issued by

Issued On March 2, 1998 Edward S. Zub

Docket No. G-01551A-97-0226 Senior Vice President

Effective March 4, 1998
Decision No. 60591