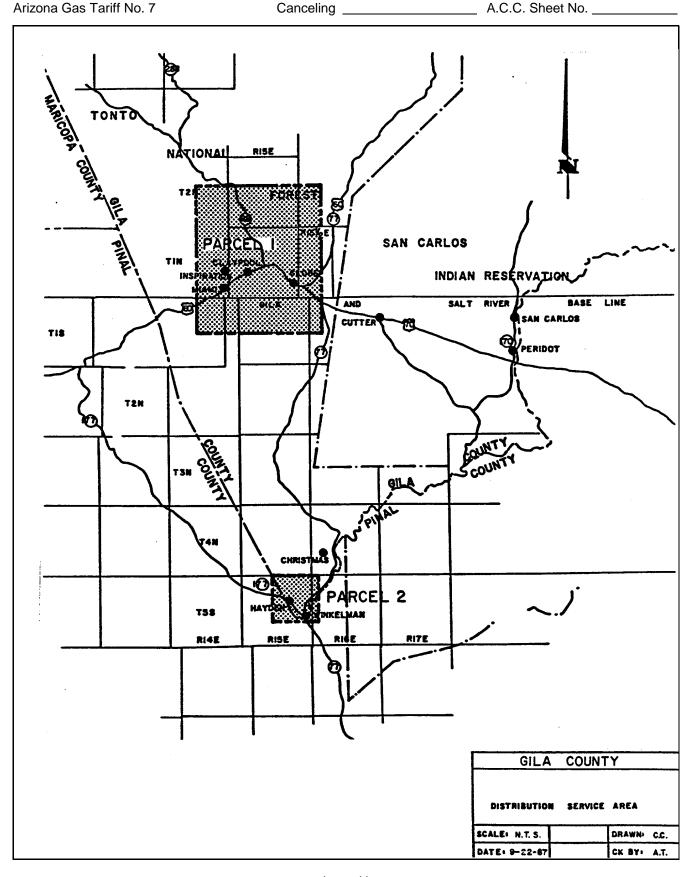
Original A.C.C. Sheet No. 132
Canceling A.C.C. Sheet No.



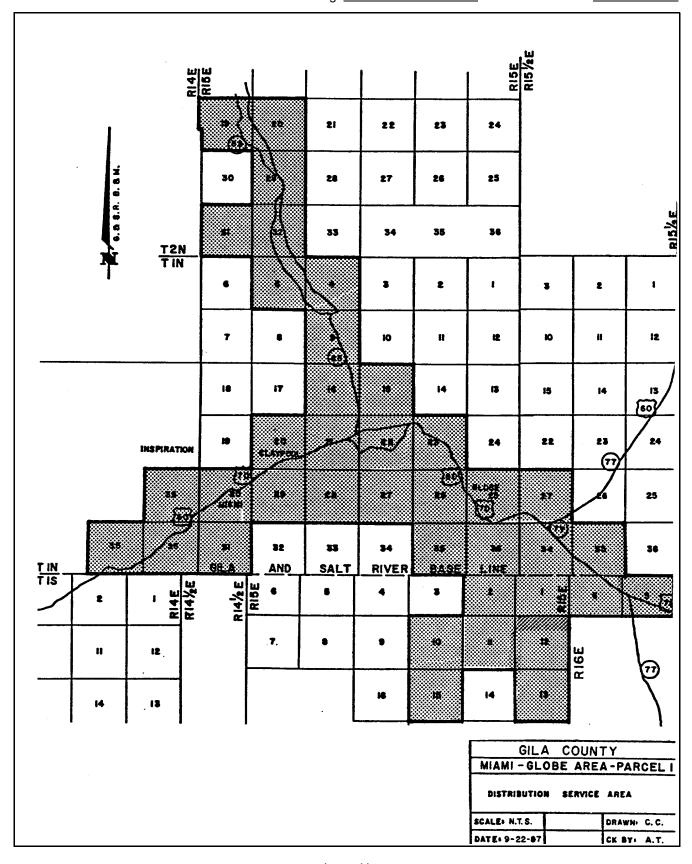
 Issued On
 August 29, 1997

 Docket No.
 U-1551-96-596

Issued by Edward S. Zub Senior Vice President

Effective September 1, 1997

Decision No. 60352



Issued On August 29, 1997

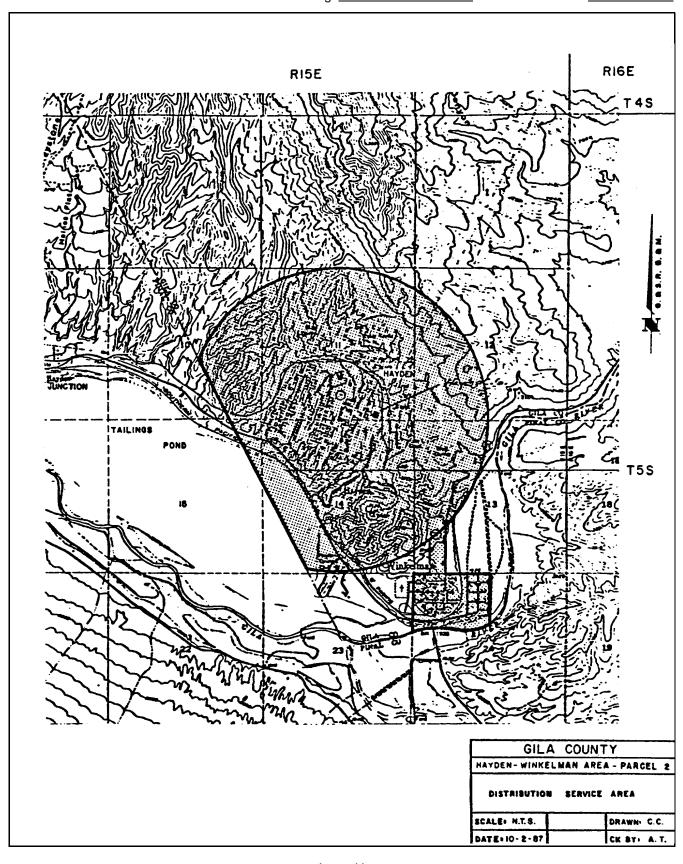
Docket No. U-1551-96-596

Issued by Edward S. Zub Senior Vice President

Effective September 1, 1997

Decision No. 60352

Original A.C.C. Sheet No. 134
Canceling A.C.C. Sheet No. 134



Issued On August 29, 1997

Docket No. U-1551-96-596

Issued by
Edward S. Zub
Senior Vice President

Effective September 1, 1997

Decision No. 60352

SOUTHWEST GAS CORPORATION P.O. Box 98510 Las Vegas, Nevada 89193-8510 Arizona Gas Tariff No. 7

	Original	A.C.C. Sheet No.	135
Canceling		A.C.C. Sheet No.	

RULE NO. 2

CERTIFICATED GAS SERVICE AREA

The service area of Southwest Gas Corporation within Miami-Globe, County of Gila, State of Arizona, Gila and Salt River Baseline and Meridian, includes the following described area:

- 1. Township 2 North, Range 15 East, All of Sections 19, 20, 29, 31 and 32.
- 2. Township 1 North, Range 14 East, All of Sections 25, 35 and 36.
- 3. Township 1 North, Range 15 East, All of Sections 4, 5, 9, 15, 16, 20, 21, 22, 23, 25, 26, 27, 28, 29, 30, 31, 35 and 36.
- 4. Township 1 North, Range 15½ East, All of Sections 27, 34 and 35.
- 5. Township 1 South, Range 15 East, All of Sections 1, 2, 10, 11, 12, 13 and 15.
- 6. Township 1 South, Range 16 East, All of Sections 5 and 6.

August 29, 1997

Docket No. U-1551-96-596

Issued by
Edward S. Zub
Sonior Vice Presiden

Effective September 1, 1997

Senior Vice President Decision No. 60352

SOUTHWEST GAS CORPORATION P.O. Box 98510 Las Vegas, Nevada 89193-8510 Arizona Gas Tariff No. 7

	Original	A.C.C. Sheet No.	136
Canceling	-	A.C.C. Sheet No.	

RULE NO. 2

CERTIFICATED GAS SERVICE AREA

The service area of Southwest Gas Corporation within Hayden-Winkleman, County of Gila, State of Arizona, Gila and Salt River Baseline and Meridian, includes the following described area:

- 1. Township 5 South, Range 15 East, All of that portion of Sections 10, 11, 12, 13, 14 and 15 lying within a circle, one (1) mile in radius, centered at the southeast corner of the southwest quarter (SW 1/4) of said Section 11, and lying within Gila County, Arizona. Also, that portion of said Section 13 easterly from the west line of said Section 13 and along the south line thereof to Lobo Lane; thence north on Lobo Lane to Thorne Avenue; thence east and south on Thorne Avenue to the south line of said Section 13.
- 2. Township 5 South, Range 15 East, That portion of the northwest quarter (NW 1/4) of Section 24, lying within Gila County. Bounded on the south by the Gila River and on the east by the east line of said northwest quarter (NW 1/4) of Section 24.

Issued by
Issued On August 29, 1997 Edward S. Zub Effective September 1, 1997
Docket No. U-1551-96-596 Senior Vice President Decision No. 60352