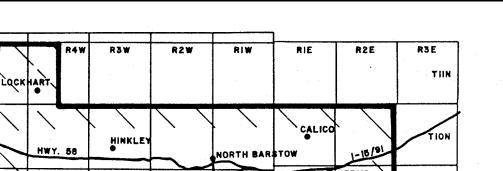
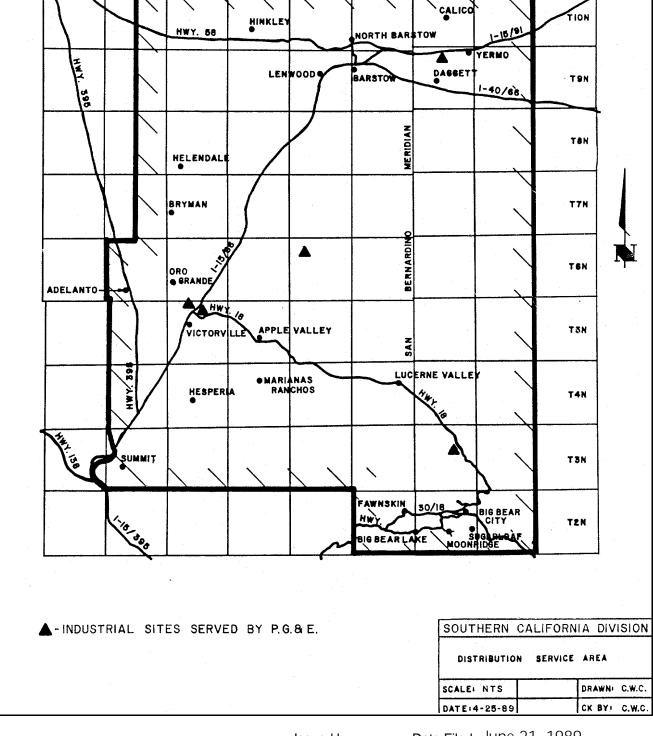
R5W

R6W



Canceling _



 Advice Letter No. 404 Supplement
 Issued by

 Decision No.
 Executive Vice President

Date Filed June 21, 1989 Effective June 21, 1989 Resolution No.

DESCRIPTION OF SERVICE AREA

- A. The service area of Southwest Gas Corporation within the County of San Bernardino, State of California, San Bernardino Baseline and Meridian, includes the following described area:
 - 1. Township 11 North, Range 5 West, All of Sections 1, 2, 3, 10, 11, 12, 13, 14, 15, 22, 23, 24, 25, 26, 27, 34, 35, and 36.
 - 2. Township 11 North, Range 4 West, All of Sections 4, 5, 6, 7, 8, 9, 16, 17, 18, 19, 20, 21, 28, 29, 30, 31, 32, and 33.
 - 3. Township 10 North, Range 5 West, All of Sections 1, 2, 3, 10, 11, 12, 13, 14, 15, 22, 23, 24, 25, 26, 27, 34, 35, and 36.
 - 4. Township 10 North, Ranges 4, 3, 2, and 1 West and Ranges 1 and 2 East.
 - 5. Township 9 North, Range 5 West, All of Sections 1, 2, 3, 10, 11, 12, 13, 14, 15, 22, 23, 24, 25, 26, 27, 34, 35, and 36.
 - 6. Township 9 North, Ranges 4, 3, 2, and 1 West and Ranges 1 and 2 East.
 - 7. Township 8 North, Range 5 West, All of Sections 1, 2, 3, 10, 11, 12, 13, 14, 15, 22, 23, 24, 25, 26, 27, 34, 35, and 36.
 - 8. Township 8 North, Ranges 4, 3, 2, and 1 West and Ranges 1 and 2 East.
 - 9. Township 7 North, Range 5 West, All of Sections 1, 2, 3, 10, 11, 12, 13, 14, 15, 22, 23, 24, 25, 26, 27, 34, 35, and 36.
 - 10. Township 7 North, Ranges 4, 3, 2, and 1 West and Ranges 1 and 2 East.
 - 11. Township 6 North, Ranges 5, 4, 3, 2, and 1 West and Ranges 1 and 2 East.
 - 12. Township 5 North, Range 5 West, All of that portion lying east of the existing Southern California Gas Company Transmission Pipeline No. 1185, and south of the southerly property line and east of the easterly property line, of the Southern California Gas Property known as the Adelanto Compressor Station in Section 6.
 - 13. Township 5 North, Ranges 4, 3, 2, and 1 West and Ranges 1 and 2 East.

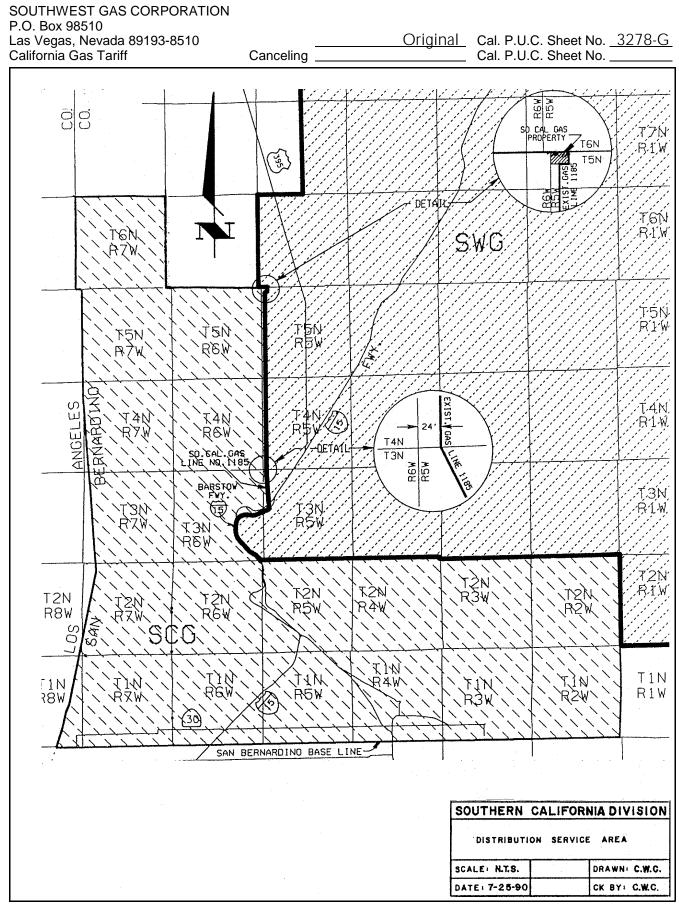
DESCRIPTION OF SERVICE AREA (Continued) 14. Township 4 North, Range 5 West, All of that portion lying east of the existing Southern California Gas Company Transmission Pipeline No. 1185. 15. Township 4 North, Ranges 4, 3, 2, and 1 West and Ranges 1 and 2 East. 16. Township 3 North, Range 6 West, All of that portion lying southerly, easterly and northerly of the centerline improvement line of Interstate Route 15 as shown on State of California, Transportation Agency, Department of Public Works, Division of Highways, Right-of-Way Map. 17. Township 3 North, Range 5 West, All of that portion lying east of the existing Southern California Gas Company Transmission Pipeline No. 1185, and southerly of the centerline improvement line of Interstate Route 15 as shown on State of California, Transportation Agency, Department of Public Works, Division of Highways, Right-of-Way Map. 18. Township 3 North, Ranges 4, 3, 2, and 1 West and Ranges 1 and 2 East. 19. Township 2 North, Range 1 West and Ranges 1 and 2 East. Β. The aforesaid Southern California service area of Southwest Gas Corporation is more particularly described as follows: Beginning at the northwest corner of Section 3, Township 11 North, Range 5 West; thence easterly along the north line of Sections 3, 2, and 1, to the northeast corner of said Section 1, said Township and Range; thence continuing easterly along the north line of Sections 6, 5, and 4, Township 11 North, Range 4 West, to the northeast corner of said Section 4, said Township and Range; thence southerly along the east line of Sections 4, 9, 16, 21, 28, and 33, Township 11 North, Range 4 West, to the southeast corner of said Section 33, said Township and Range; thence easterly along the north line of Sections 3, 2, and 1, Township 10 North, Range 4 West, to the northeast corner of said Section 1, said Township and Range; thence continuing easterly along the north line of Township 10 North, Ranges 3, 2, and 1 West, and Ranges 1 and 2 East, to the northeast corner of said Township 10 North, Range 2 East; thence southerly along the east line of Townships 10, 9, 8, 7, 6, 5, 4, 3, and 2 North, Range 2 East, to the southeast corner of said Township 3 North, Range 2 East; thence westerly

		Issued by	Date Filed July 30, 1990	
Advice Letter No.	419	Marvin R. Shaw	Effective September 8, 1990	
Decision No.	88-12-090	Executive Vice President	Resolution No.	

DESCRIPTION OF SERVICE AREA (Continued)

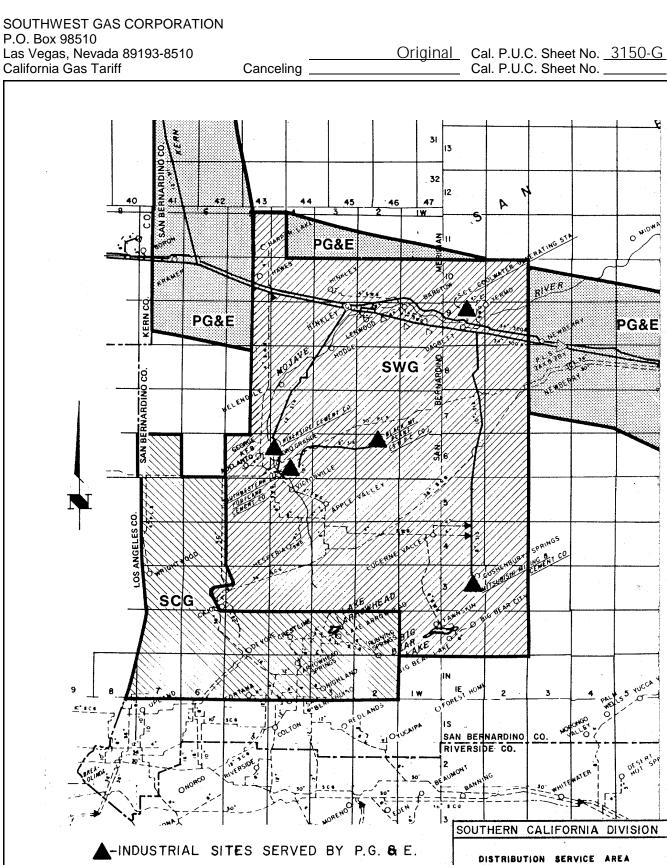
along the south line of Township 2 North, Ranges 1 and 2 East and Range 1 West, to the southwest corner of said Township 2 North, Range 1 West; thence northerly along the west line of said Township 2 North, Range 1 West, to the northwest corner of said Township and Range; thence westerly along the south line of Township 3 North, Ranges 2, 3, 4, and 5 West, to the southwest corner of Township 3 North, Range 5 West; thence continuing westerly along the south line of Township 3 North, Range 6 West, to the intersection with the centerline improvement line of Interstate Route 15 as shown on State of California, Transportation Agency, Department of Public Works, Division of Highways, Right-of-Way Map; thence northwesterly, northerly, and northeasterly along said centerline improvement line of said Interstate Route 15, to its intersection with that certain line labeled " LL E. RD. BD. " as shown on State of California, Transportation Agency, Department of Public Works, Division of Highways, Right-of-Way Number 909031 of said Township 3 North, Range 6 West; thence northeasterly along said " LL E. RD. BD. " line to its intersection with the east edge of the existing Southern California Gas Company Transmission Pipeline No. 1185, being within Township 3 North, Range 5 West; thence northerly along the east edge of said Southern California Gas Company Transmission Pipeline No. 1185, through its varying course within Townships 4 and 5 North, Range 5 West, to its intersection with the south line of the Southern California Gas Company Property, known as Adelanto Compressor Station in Section 6, Township 5 North, Range 5 West; thence easterly along the south line, to the southeast corner of said Property; thence northerly along the east line, to the north line of Township 5 North, Range 5 West; thence westerly along the south line of Township 6 North, Range 5 West, to the southwest corner of said Township and Range; thence northerly along the west line of Township 6 North, Range 5 West, to the northwest corner of said Township and Range; thence easterly along the north line of Sections 6, 5, and 4, said Township and Range, to the northeast corner of said Section 4, said Township and Range; thence northerly along the centerline of Townships 7, 8, 9, 10, and 11 North, Range 5 West, to the northwest corner of Section 3, Township 11 North, Range 5 West, to the point of beginning.

		Issued by	Date Filed	July 30, 1990
Advice Letter No.	419	Marvin R. Shaw	Effective	September 8, 1990
Decision No.	88-12-090	Executive Vice President	Resolution No.	



Advice Letter No.419Issued byDecision No.88-12-090Executive Vice President

Date Filed <u>July 30, 1990</u> Effective <u>September 8, 1990</u> Resolution No._____



 DISTRIBUTION SERVICE AREA

 SCALE: NTS
 DRAWN: C.W.C.

 DATE: 5 - 9 - 89
 CK BY: C.W.C.

 Issued by
 Date Filed June 21, 1989

Issued byDate FiledJune 21, 1989Advice Letter No.404 SupplementMarvin R. ShawEffectiveJune 21, 1989Decision No.Executive Vice PresidentResolution No.Effective